

Phil Norrey Chief Executive

To: The Chairman and Members of

the East Devon Highways and Traffic Orders Committee

County Hall Topsham Road Exeter Devon EX2 4QD

(See below)

Your ref : Date : 22 November 2016

Our ref : Please ask for : Stephanie Lewis 01392 382486

Email: stephanie.lewis@devon.gov.uk

EAST DEVON HIGHWAYS AND TRAFFIC ORDERS COMMITTEE

Wednesday, 30th November, 2016

A meeting of the East Devon Highways and Traffic Orders Committee is to be held on the above date at 10.00 am at Committee Suite, The Knowle, Sidmouth to consider the following matters.

P NORREY Chief Executive

AGENDA

PART 1 - OPEN COMMITTEE

- 1 <u>Apologies</u>
- 2 <u>Minutes</u> (Pages 1 4)

Minutes of the meeting held on 25 July 2016.

3 <u>Items Requiring Urgent Attention</u>

Items which in the opinion of the Chairman should be considered at the meeting as a matter of urgency.

MATTERS FOR DECISION

4 <u>Devon Highways Update</u>

Presentation by the Chief Officer for Highways, Infrastructure Development and Waste.

5 <u>Sidford Cross Pedestrian Crossing</u>

Presentation by the Head of Planning, Transportation and Environment.

6 <u>Updated Road Warden Scheme</u> (Pages 5 - 10)

Report of the Head of Highways, Capital Development and Waste (HCW/16/70)

Electoral Divisions: All in East Devon

7 <u>Crannaford Level Crossing Highway Reprofiling</u> (Pages 11 - 18)

Report of the Head of Planning, Transportation and Environment (PTE/16/64)

Electoral Division: Broadclyst & Whimple

STANDING ITEMS

8 <u>Petitions/Parking Policy Reviews</u>

[An item to be taken under s18 of the Traffic Management Act 2004 relating to any reviews of parking policy sought in line with the Council's Petition Scheme] (https://new.devon.gov.uk/democracy/guide/constitutionparts2-4/part-4-section-7petition scheme/)

MATTERS FOR INFORMATION

9 *70 Transport Capital Programme 2016/2017 (Pages 19 - 32)

The Cabinet considered the Report of the Head of Planning, Transportation and Environment (PTE/16/43) on the revised transport capital programme for 2016/17, excluding maintenance.

It was MOVED by Councillor Leadbetter, SECONDED by Councillor Hughes, and

RESOLVED

(e) that Report PTE/16/43 be also circulated, for information, to Highways & Traffic Orders Committees.

Electoral Divisions: All in East Devon

10 <u>Dates of Future Meetings</u>

The Committee noted the following dates:

10 March, 24 July and 30 November 2017 and 16 March 2018

MEMBERS ARE REQUESTED TO SIGN THE ATTENDANCE REGISTER

Part II Reports

Members are reminded that Part II reports contain exempt information and should therefore be treated accordingly. They should not be disclosed or passed on to any other person(s).

Members are also reminded of the need to dispose of such reports carefully and are therefore invited to return them to the Democratic Services Officer at the conclusion of the meeting for disposal.

Agenda Items and Attendance of District & Town/Parish Councillors

Under the provisions of Standing Order 23, any member of the HATOC (including the District Council representatives) may put an item on the Agenda for the HATOC relevant to the functions of the Committee, subject to them giving notice in writing to the Chief Executive of the matter to be discussed by 9.00am on the eighth working day before the meeting.

Any member of the District Council for the area covered by the HATOC who is not a member of the Committee, or a Town or Parish Councillor within the area covered by the HATOC, may, after giving 24 hours' notice in writing to the Chief Executive, attend and speak to any item on the Agenda with the consent of the Committee.

For further information please contact Stephanie Lewis on 01392 382486.

Membership

County Councillors

Councillors Councillors Bowden, Channon, Diviani, Hone, B Hughes, S Hughes, Knight, Moulding, Randall Johnson, Wragg, Wright.

East Devon District Council

Councillors B Bailey, M Coppell, P Stott and D Atkins

Declaration of Interests

Members are reminded that they must declare any interest they may have in any item to be considered at this meeting, prior to any discussion taking place on that item.

Access to Information

Any person wishing to inspect any minutes, reports or lists of background papers relating to any item on this agenda should contact Stephanie Lewis on 01392 382486.

Agenda and minutes of the Committee are published on the Council's Website

Webcasting, Recording or Reporting of Meetings and Proceedings

The proceedings of this meeting may be recorded for broadcasting live on the internet via the 'Democracy Centre' on the County Council's website. The whole of the meeting may be broadcast apart from any confidential items which may need to be considered in the absence of the press and public. For more information go to: http://www.devoncc.public-i.tv/core/

In addition, anyone wishing to film part or all of the proceedings may do so unless the press and public are excluded for that part of the meeting or there is good reason not to do so, as directed by the Chairman. Any filming must be done as unobtrusively as possible from a single fixed position without the use of any additional lighting; focusing only on those actively participating in the meeting and having regard also to the wishes of any member of the public present who may not wish to be filmed. As a matter of courtesy, anyone wishing to film proceedings is asked to advise the Chairman or the Democratic Services Officer in attendance so that all those present may be made aware that is happening.

Members of the public may also use Facebook and Twitter or other forms of social media to report on proceedings at this meeting. An open, publicly available Wi-Fi network (i.e. DCC) is normally available for meetings held in the Committee Suite at County Hall. For information on Wi-Fi availability at other locations, please contact the Officer identified above.

Public Participation

Any member of the public resident in the administrative area of the County of Devon may make a presentation on any proposed traffic order being considered by the Committee. Any request to make a presentation must be given to the Chief Executive's Directorate, County Hall, Exeter by 12 noon on the third working day before the relevant meeting.

For further information please contact Stephanie Lewis on 01392 382486.

Emergencies

In the event of the fire alarm sounding leave the building immediately by the nearest available exit, following the fire exit signs. If doors fail to unlock press the Green break glass next to the door. Do not stop to collect personal belongings, do not use the lifts, do not re-enter the building until told to do so.

Mobile Phones

Please switch off all mobile phones before entering the Committee Room or Council Chamber

If you need a copy of this Agenda and/or a Report in another format (e.g. large print, audio tape, Braille or other languages), please contact the Information Centre on 01392 380101 or email to: centre@devon.gov.uk or write to the Democratic and Scrutiny Secretariat at County Hall, Exeter, EX2 4QD.



Induction loop system available

EAST DEVON HIGHWAYS AND TRAFFIC ORDERS COMMITTEE 25/07/16

EAST DEVON HIGHWAYS AND TRAFFIC ORDERS COMMITTEE

25 July 2016

Present:-

Devon County Council:-

Councillors S Hughes (Chairman), C Channon, P Bowden, P Diviani, B Hughes, J Knight, S Randall-Johnson, E Wragg and C Wright

East Devon District Council:-

Councillors B Bailey and P Stott

Apologies:-

Councillor A Moulding, Devon County Council

* 1 Election of Chairman and Vice-Chairman

RESOLVED that Councillor S Hughes be elected Chairman and Councillor Knight be elected Vice-Chairman for the ensuing year.

* 2 Minutes

RESOLVED that the minutes of the meeting held on 18 March 2016 be signed as a correct record.

* 3 <u>Updated Road Warden Scheme</u>

The Committee received an update from the Head of Highways, Capital Development & Waste on the progress of the Road Warden Scheme commenting, inter alia, that:

- 32 Town & Parish Councils had now signed up to the scheme with a further 36 people receiving Chapter 8 training;
- a further 28 people were on the waiting list to receive training;
- a trial of pothole repairs using new material was being undertaken in five Parish Councils where small pot holes were filled that would otherwise have been left by the Highways Authority as they did not meet the safety requirement;
- those Parish Councils that have signed up to the scheme will be asked if they wish to take on this additional role however it will not be a mandatory role of the Road Warden;
- the scheme enabled Parishes to take on additional work that the County Council was no longer able to complete;
- a small amount of funding was available to get the project started, however it would be up to local Parish Councils to fund this scheme should they wish to take part in pot hole repairs.

* 4 Wildlife Verges

The Committee received a presentation from the Devon County Council Ecologist on Wildlife Verges within East Devon commenting, inter alia, that:

- Devon had 2,000 hectares of road verge which excluded those managed by Highways England (HE);
- 97% of the UK's wildlife meadows had been lost since the 1930s;

- verges were vital for wildlife and pollinators;
- there were 112 special verges in Devon which had been designated by the County Council due to its exceptional wildlife value, with 42 of those found in East Devon;
- changes to County Council policy had resulted in verges being cut for health and safety purposes only rather than for maintaining plant life within verges;
- this meant that without community involvement, verges were scrubbing up and their value as species rich grasslands was being lost;
- it was therefore important to encourage communities and individuals to manage their verges for wildlife through health and safety training for volunteers;
- making a small amount of funding available for communities to get involved and help manage their own wildlife verges.

* 5 Sidmouth to Sidbury Cycle and Walking Route Development

The Committee considered the report of the Head of Planning, Transportation and Environment (PTE/16/40) setting out the first stage of the Sidbury to Sidford cycle scheme, creating a direct walking and cycling connection to Sidmouth College, the Byes and the Town Centre. A new Tiger Crossing for walking and cycling had been approved by the Department for Transport as well as improvements to Laundry Lane which had received pathway improvements.

It was MOVED by Councillor Hughes, SECONDED by Councillor Knight and

RESOLVED

- (a) that the cycle scheme be approved for construction as per the plan at an estimated cost of £50,000;
- (b) that minor improvements are made to Laundry Lane to allow for walking and cycling at an estimated cost of £35,000.

* 6 Highways Safety Policy (Cabinet Minute *403/14 October 2015)

The following reference from Cabinet was noted, for information.

"(a) that the Highway Safety Policy set out in Appendix A to Report HCW/16/39 be approved and the Head of Highways, Capital Development & Waste be authorised, in consultation with the County Solicitor and the Cabinet Member for Highway Management and Flood Prevention, to approve further minor amendments to the Highway Safety Inspection Policy prior to the next full review in September 2018;

(b) that Highways & Traffic Order Committees be made aware of the revised operational policy."

* 7 <u>Locality Budgets for Highway Maintenance</u>

In accordance with Standing Order 23(2) Councillor Knight raised and the Committee discussed the use of Member's Locality Budgets to fund small highways projects where the Council could no longer afford to do so. Members noted that much of their Locality Budget was now spent on highways projects.

* 8 <u>Petitions/Parking Policy Reviews</u>

[An item taken under s18 of the Traffic Management Act, 2004 relating to any reviews of parking policy sought in line with the Council's Petition Scheme] (https://new.devon.gov.uk/democracy/guide/constitutionparts2-4/part-4-section-7-petition-scheme/).

There was no current petition for a parking review from a member of the public relating to East Devon.

EAST DEVON HIGHWAYS AND TRAFFIC ORDERS COMMITTEE 25/07/16

* 9 Action Taken Under Delegated Powers

The Committee received the Report of the Head of Highways, Capital Development and Waste (HCW/16/65) on actions taken in respect of Traffic Regulation Orders under delegated powers, following consultation with the Chairman and local County Councillors.

*DENOTES DELEGATED MATTER WITH POWER TO ACT

HCW/16/70

All Highways and Traffic Orders Committees October/November 2016

Community Road Warden Scheme

Report of the Head of Highways, Capital Development and Waste

Please note that the following recommendation is subject to consideration and determination by the Committee before taking effect.

Recommendation: It is recommenced that the changes to the Community Road Warden Scheme described in this report are supported and welcomed.

1. Introduction

This report informs the Committee of changes to the Community Road Warden Scheme in light of feedback since the scheme's introduction 2 years ago. The scheme guidance is being simplified and updated, the scope of the scheme widened to include the option to undertake minor carriageway surfacing repairs, and a process to apply for financial grants towards materials, labour and equipment introduced. The intention is to relaunch the scheme through a number of local parish and town council events to be held during November.

The approach of Devon Highways to self-help is compatible with the County Council Operating Model. It is about a flexible and innovative approach by the service to enable communities and volunteers to deliver their priority needs where, due to year on year budget reductions, the service is no longer able to deliver some types of work as its core offer.

Various ad hoc self-help schemes informed the development of the Road Warden Scheme. The ad-hoc schemes demonstrated that with a positive approach to community self-help, and a measured approach to managing the risks of working on or adjacent to the highway, groups of volunteers can work with highway officers to do some useful work.

The Road Warden scheme came from local Councils' requests to be allowed to do more, and from the vision of developing community highway champions who could carry out a wide ranging role, from administration and signposting to information, to routine works, and to fixing minor defects in road surfaces.

Devon's Road Warden scheme has attracted a lot of attention from other highway authorities who are keen to learn from our experience and launch their own similar schemes.

The Department for Transport has shown an interest in Devon's work on the Road Warden scheme. It is expected to help Devon achieve the top banding in the Department for Transport assessment for the Incentive Fund, which should enable Devon to attract more funding for highway maintenance in the future.

2. Scheme guidance

Feedback has been received that the current guidance is confusing and overly bureaucratic.

The guidance has been reviewed and is being rewritten, making it simpler and easier to understand. The Community Road Warden Scheme, in the context of the range of initiatives available for mobilising community support in the Highways Service, is shown in Appendix I.

The revised guidance will be available on the DCC website at:

https://new.devon.gov.uk/roadsandtransport/maintaining-roads/self-help-and-community-support/road-warden-scheme/

3. Pothole filling

Several parish councils have requested that the scope of the scheme be expanded to allow the filling of potholes that are of concern to the local communities, but do not meet the County Council's criteria as safety defects. A successful trial has been undertaken with 5 parish and town councils, following identification of a suitable repair product. As a result guidance is being produced to enable any community that is part of the scheme to undertake such works if they wish.

4. Financial support for communities

Over £100,000 has been allocated this financial year to enable communities to become involved in routine highway maintenance and undertake specific highway related projects, and funding bids will be made to enable this support to continue in future years.

Local councils are to be invited to apply for grants towards the costs of materials, labour and equipment to enable them to undertake works that contribute to the maintenance of the highway or to specific highway related projects. If the number of applications received exceeds the budget available, it is proposed that a panel including representatives of Devon Association of Local Councils will determine the allocation of the funds between the applicants.

5. Relaunch of the scheme

Following feedback from last year's highway conferences for parish and town councils a modified conference format is proposed this year. There will be more local events, with a less structured agenda, allowing representatives from the local councils to discuss the issues they want with the appropriate highway officers.

The events are due to be held during November.

The opportunity will be taken to relaunch the Community Road Warden Scheme at these events.

6. Options/Alternatives

The Community Road Warden Scheme could remain as at present, but the County Council would not be learning from experiences and feedback received over the first two years.

Consideration could be given to removing the scheme, and the opportunity for local communities who want to contribute to an improved and safer local environment would be lost.

7. Consultations

Feedback on the scheme since its introduction has been received ad hoc from local councils and County Members, and through presentations at the highway conferences for parish and town councils, DALC events and HATOC meetings.

8. Financial Considerations

£102,000 has been allocated in the revenue budget for 2016/17 to support highway community self help.

9. Legal Considerations

The lawful implications/consequences of the Community Road Warden Scheme have been considered and taken into account in the preparation of the guidance and associated agreement.

10. Risk Management Considerations

The required training for Community Road Wardens includes the risk assessment process to be undertaken for all work on the highways.

11. Reasons for Recommendation

The Community Road Warden Scheme has been reviewed and updated in light of feedback over the early years of its operation.

David Whitton Head of Highways, Capital Development and Waste

Electoral Divisions: All

Local Government Act 1972: List of Background Papers

Contact for enquiries: Tony Matthews

Room No: AB1

Tel No: 01392 383000

Background Paper Date File Ref.

None

tm210916h sc/cr/community road warden scheme 03 220916

Appendix I To HCW/16/70

	Mobilising Community Support in the Highways Service				
	Snow Warden Scheme	Parish Paths Partnership	Highway Self-Help Scheme	Community Road Warden Scheme	
Brief Description of scheme	Snow Wardens volunteers organise and deliver winter maintenance priorities of communities on routes not gritted by Devon Highways. For example: Ordering grit supplies, Organising and deploying volunteers to clear snow, Organising and deploying volunteers to spread grit when icy conditions are forecast.	Parish Partnership volunteers can organise and carry out work on the Public Rights of Way network in the Parish. For example: Cut back vegetation, Repair fencing, Improve stiles.	Highway Self-Help can allow a group of volunteers to carry out a highway maintenance or improvement projects on the local road network. For example: Repair a figure post signs, Improve drainage systems, Repair decorative fencing.	The Community Road Warden can be the highways "Champion" providing support in a community to: • accessing highway information, • Carry out administrative work, • Survey highway features. • organise minor works programmes, • carry out minor work, • Interface with the local Neighbourhood Highways Officer	
Link to Guidance	http://www.devon.gov.uk/snow-wardens.pdf	http://www.devon.gov.uk/ index/environmentplannin g/public rights of way/pa rish paths partnership sc heme.htm	https://new.devon.gov.uk/ roadsandtransport/mainta ining-roads/self-help-and- community-support/	https://new.devon.gov.uk/ roadsandtransport/maintai ning-roads/self-help-and- community-support/	

\triangleright
Ó
$\overline{\mathfrak{O}}$
Ĭ
Q
B
te
<u> </u>
\preceq
0

	Mobilising Community Support in the Highways Service				
	Snow Warden Scheme	Parish Paths Partnership	Highway Self-Help Scheme	Community Road Warden Scheme	
Outline of what DCC will provide	 DCC Provide: Training, Advice, Grit Bins, Grit, once a year supply only. 	 DCC Provide: Training, Grants for equipment, Limited supply of materials 	 DCC Provides: Advice on schemes that are a priority for local people, If agreed, a road closure, 	 DCC Provides: Training, Advise, Limited funding for materials or tools, Limited supply of agreed materials Third party insurance cover for work carried out as agreed with HNO. 	
Outline of what volunteers can do	 Snow Wardens: Receive and respond locally to weather alerts, Organise volunteers, Organise purchase of more grit if needed, 	 Volunteers: Organise volunteer work, Communication with PROW Officer 	 Self-Help Volunteers: Complete the work as agreed by the Local Neighbourhood Officer, Materials as agreed, Funding as agreed 	 Community Road Warden: Volunteering time, Communications with NHO and within community, Programmes of volunteer work, Takes responsibility for following agreed method statements and risk assessment. 	

PTE/16/64

East Devon Highways and Traffic Orders Committee 30 November 2016

Crannaford Level Crossing Highway Reprofiling

Report of the Head of Planning, Transportation and Environment

Please note that the following recommendation is subject to consideration and determination by the Committee before taking effect.

Recommendation: It is recommended that the scheme shown on plan B23000366-0102 included in Appendix II is approved for detailed design and construction at an estimated cost of £250,000.

1. Introduction

This report seeks approval for some highway works on Crannaford Lane on the northern approach to the Half-Barrier Level Crossing on the Exeter to Waterloo mainline so as to reduce the danger of heavy goods vehicles grounding. This is something that Network Rail has requested is addressed as part of the consented Cranbrook New Community development. Section 106 funding has been secured as part of the Cranbrook development to deliver the improvements.

2. Background

Crannaford Lane is a rural, unclassified road providing one of the few vehicular crossings of the Exeter to Waterloo mainline between Exeter and Whimple (see Appendix I). Traffic levels on the road are very low, with counts from April 2015 indicating approximately 430 vehicles two-way, including 62 HGV movements crossing the rail line daily. There is limited vehicular and negligible pedestrian demand (both existing and forecast) for travel between the B3174 (previously the old A30) and Broadclyst via Crannaford Lane, with the main traffic movements associated with the Town and Country Supplies store just north of the crossing.

As part of the Cranbrook development, Crannaford Lane was realigned to form a minor arm at a priority junction with the east-west Main Local Route that passes through Cranbrook. Owners of the Town and Country Supplies store have previously identified the difficulties for HGVs accessing their site. Firstly, all HGVs must travel to/from the site from the south due to the tight entrance turning radius, preventing large vehicles accessing the store from the north and secondly, larger vehicles have difficulties on the steep, northbound approach to the level crossing, particularly during winter months. Network Rail has also identified the grounding of vehicles on the half-barrier level crossing as a safety risk - at a 2015 meeting with the Cranbrook New Community Partners and Devon County Council, Network Rail sought that the re-profiling works be progressed.

3. Proposal

The proposed scheme includes changes to the vertical alignment of the public highway on the northbound approach to Crannaford Level Crossing with the intention of reducing the danger of grounding on the crossing. The scheme is shown in Appendix II. The longitudinal and cross section drawings in Appendix III provide a clear demonstration of how the proposals allow a smoother transition for vehicles crossing the level crossing, compared to the existing alignment of the road.

Given the potential land take on the Cranbrook Education Campus land, a reinforced concrete cantilever retaining wall is the landowner's preferred option on the eastern side of the road and has been designed to accommodate abnormal load traffic and pedestrian loading from a timber post and rail fence. On the western side of the road, the landowner has expressed a preference for an embankment, which has been accommodated in the design.

To reduce the impact on the level crossing apparatus and the stability of the railway, the proposed road level within 9.4m of the crossing could be achieved by raising ground levels, without a retaining wall, which would reduce the need for deep excavations in this vicinity.

The scheme has been designed with consideration to the Design Manual for Roads and Bridges' *TD 9/93 Road Geometry*. The Office of Rail Regulation's *Level Crossings: A Guide for Managers, Designers and Operators* provides design guidance on similar roads that have a daily vehicle usage of less than 2,000 vehicles. The design is considered suitable and is expected to reduce the likelihood of articulated vehicles grounding.

Detailed design is expected to take 4 months and then will be subject to gaining the necessary Network Rail/environmental approvals. The programming of this is outside our control. Construction is expected to take approximately 4 months.

4. Options/Alternatives

There are limited alternatives that would address the issue of grounding vehicles. Feasibility options were considered and costed for an embankment solution on both sides of the road and for a retaining wall on both sides of the road. Retaining walls reduces the land take; however represents a more costly solution. The loss of land on the Cranbrook Education Campus side of the road was a constraint and resulted in the hybrid design, which best satisfied both landowners' needs.

Doing nothing would not address concerns raised by both Network Rail and the business owner north of the level crossing.

5. Consultations/Representations

Meetings have been held with Network Rail and other adjacent landowners who have all indicated in principle support for the scheme. Discussions with the Town and Country Supplies business, just north of the level crossing, previously highlighted the difficulties with the gradient on the northbound approach to the level crossing, which causes problems for HGV deliveries, particularly during winter months. The proposed changes are expected to improve conditions.

6. Financial Considerations

A Section 106 contribution of £275,000 has been secured from the Cranbrook New Community Partners towards raising the vertical alignment of the public highway on the northbound approach to the Crannaford Level Crossing. The scheme will therefore be fully funded using developer contributions including any Network Rail fees.

7. Environmental Impact Considerations

An ecology investigation has concluded that the overall impact on the ecological resource present is likely to be neutral at the local level. It does however stipulate that due to potential for nesting birds, dormice and reptiles, vegetation clearance should be undertaken with the supervision of an ecologist. A mitigation licence will be required from Natural England in respect of any potential disturbance to protected species.

8. Equality Considerations

Where relevant to the decision, the Equality Act 2010 Public Sector Equality Duty requires decision makers to give due regard to the need to:

- eliminate discrimination, harassment, victimisation and any other prohibited conduct;
- advance equality by encouraging participation, removing disadvantage, taking account of disabilities and meeting people's needs; and
- foster good relations between people by tackling prejudice and promoting understanding.

taking account of age, disability, race/ethnicity (includes Gypsies and Travellers), gender and gender identity, religion and belief, sexual orientation, pregnant women/new and breastfeeding mothers, marriage/civil partnership status in coming to a decision, a decision maker may also consider other relevant factors such as caring responsibilities, rural isolation or socio-economic disadvantage.

The type of works being proposed are expected to have a neutral impact on the nine protected characteristic groups.

9. Legal Considerations

There are no specific legal considerations associated with this scheme.

10. Risk Management Considerations

Discussions have been held with landowners to gain 'in principle' acceptability of the scheme. Highway and structural works at the northern extent of the scheme will be undertaken at night due to the close proximity of the railway. In order to ensure the works do not destabilise the rail line, supervision fees have allowed for the cost of a surveyor for 2 weeks during the works that take place closest to the railway line.

The scheme is not adding to the drainage catchment area, therefore no allowance is considered necessary. Ecological mitigation is described in section 7 and no works will be required to raise the BT underground cables, which run along the road.

11. Summary/Conclusions/Reasons for Recommendations

The proposed reprofiling of Crannaford Lane on the northbound approach to the Exeter to Waterloo mainline half-barrier level crossing reduces the risk of large vehicles grounding at the level crossing. The scheme is supported in principle by adjacent landowners and will be fully funded by the New Community Partners as part of the consented Cranbrook development.

Dave Black Head of Planning, Transportation and Environment

Electoral Division: Broadclyst & Whimple

Local Government Act 1972: List of Background Papers

Contact for enquiries: Jamie Hulland

Room No: AB2 Lucombe House, County Hall

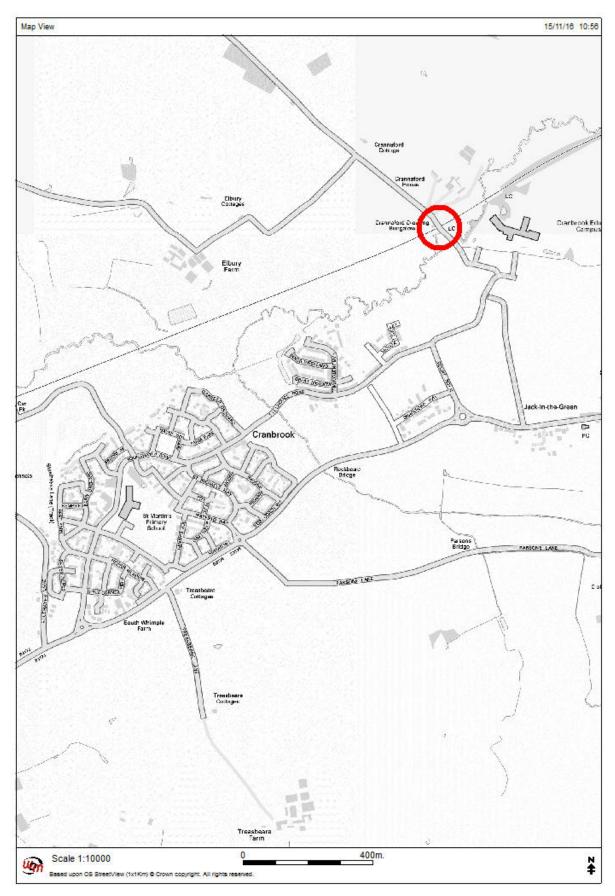
Tel No: 01392 383234

Background Paper Date File Ref.

Nil

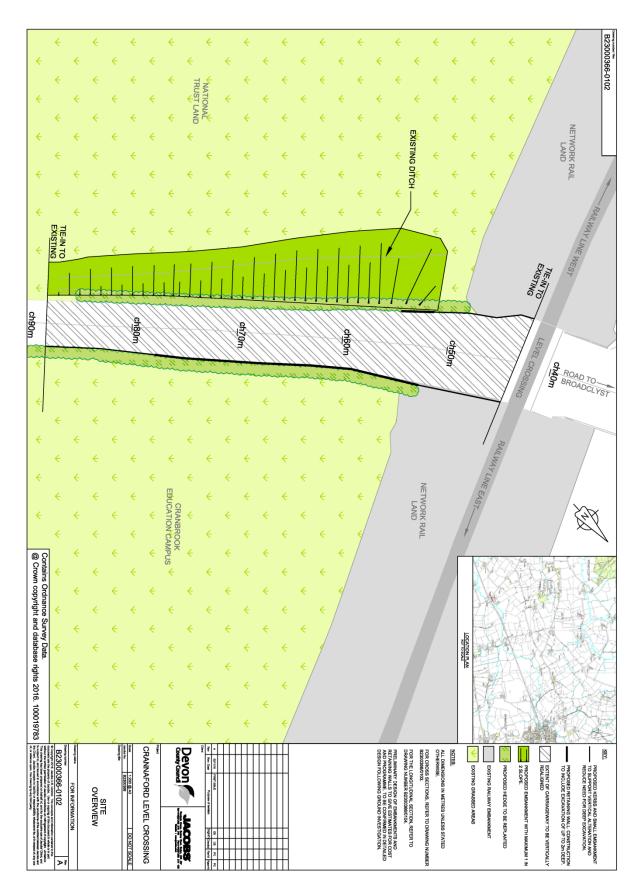
jh161116edh sc/cr/crannaford level crossing highway reprofiling 03 221116

Appendix I To PTE/16/64

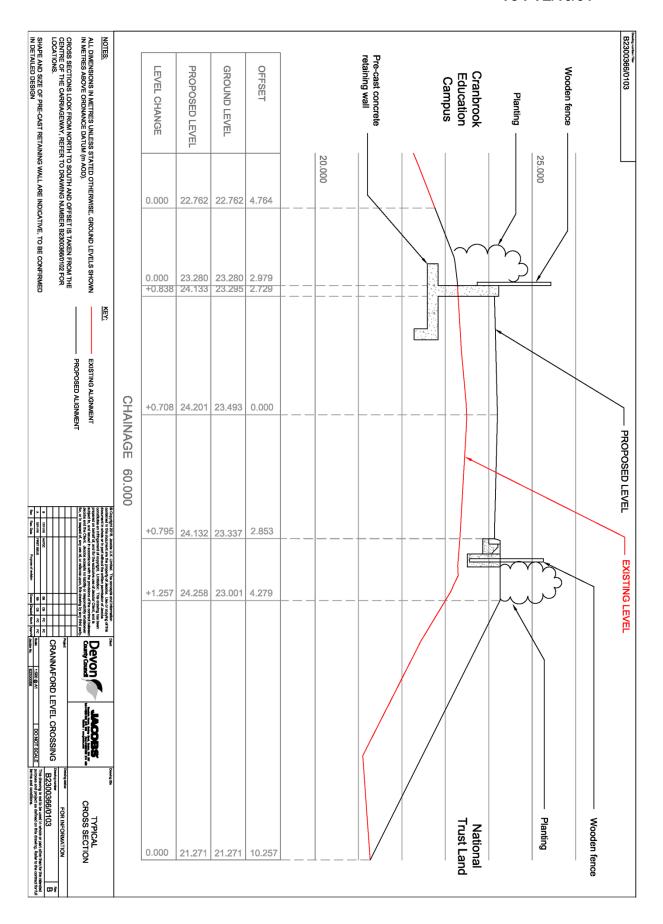


Page 15

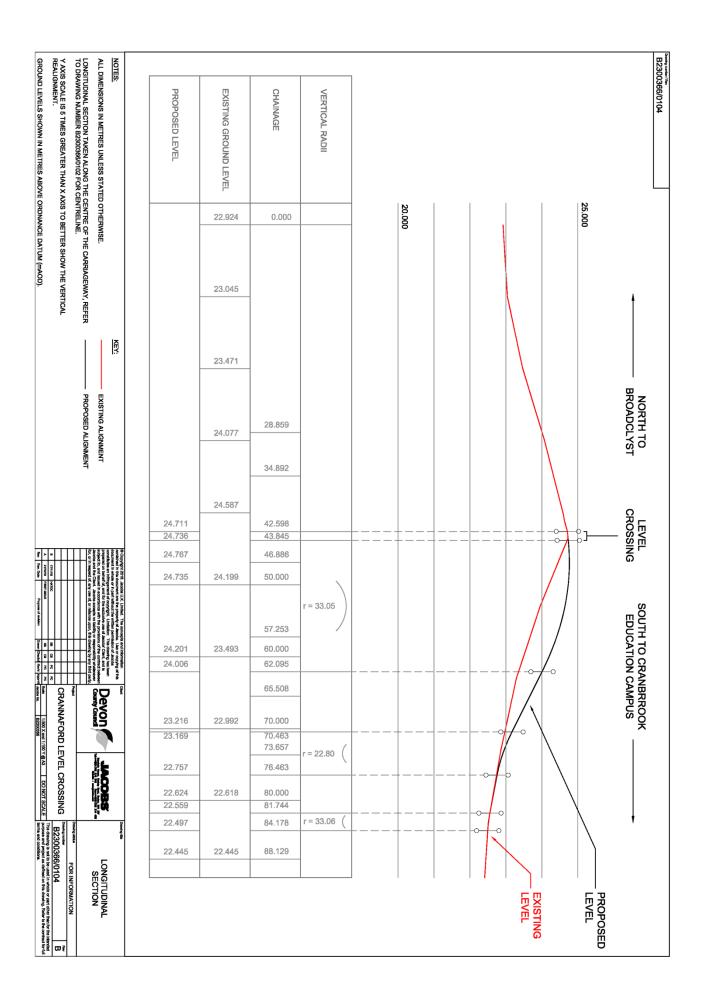
Appendix II To PTE/16/64



Appendix III To PTE/16/64



Page 17



PTE/16/43

Cabinet 14 September 2016

Transport Capital Programme 2016/17

Report of Head of Planning, Transportation and Environment

Please note that the following recommendations are subject to consideration and determination by the Cabinet (and confirmation under the provisions of the Council's Constitution) before taking effect.

Recommendation:

- (a) approval is given to enhance the Place 2016/17 capital programme by £0.837 million with £0.718 million from developer and £0.119 million external contributions;
- (b) of the enhancements above, £0.275 million is forward funded to enable schemes to proceed in advance of the funding being received;
- (c) revised budgets are allocated to the Local Transport Plan (LTP) schemes set out in Appendix I;
- (b) that amendments to the Integrated Block allocations are delegated to the Head of Planning, Transportation and Environment in consultation with the Cabinet Member for Highway Management and Flood Prevention or Cabinet Member for Economy, Growth and Cabinet Liaison for Exeter.

1. Summary

This report seeks approval to a revised transport capital programme for 2016/17 (excluding maintenance).

2. Background

Cabinet previously approved a two year programme in September 2015 for capital transport schemes in 2015/16 and 2016/17. Since then various factors have required an update to the 2016/17 programme reflecting changes in some scheme costs, funding sources and timing.

Funding pressures remain tight with the Local Transport Plan Integrated Block settlement from Government at an annual level of around £3.6m compared to over £6m a few years ago and over £10m in 2009/10. Other local contributions such as Section 106 (S106) or Community Infrastructure Levy (CIL) are also under significant pressure. External funding sources continue to support a major part of the capital programme.

3. Proposal

The focus of the 2016/17 programme remains substantially unchanged from that in the September 2015 report, supporting economic growth alongside Local Plans. A significant proportion of the programme is helping to deliver major schemes, many of which are either under construction or are in advanced design stages. DCC's funding in these cases is used for design work, land purchase and the remainder of the local contribution where this is required to meet external funding commitments. This is particularly the case for the current Growth Deal1 and Coastal Communities Fund awards which make up a substantial proportion of the capital programme in 2016/17. The County Council plays an important part

in negotiating other local contributions including CIL and S106. Appendix I details the revised 2016/17 programmes.

Walking and Cycling

The prioritisation of the old A380 through Kingkerswell for use by pedestrians and cyclists, the completion of the Exe Estuary route into Dawlish town centre, and the A39 pedestrian and cycle bridge to the proposed new employment area at Roundswell (Barnstaple) along with a further section of the Wray Valley Trail between Moretonhampstead and Lustleigh are the four main schemes planned for completion or substantial starts in this financial year. The Kingskerswell and Dawlish scheme allocations reflect the revised scheme costs following detailed design and consultation.

These are supported by the first phase of the Sidford – Sidbury cycle route, a further section of the Stop Line Way, further stages of the Pegasus Way, NCN2 Western Road Ivybridge and a continued programme of cycle parking and associated facility improvements at employer, school and other key locations across the county. There is an allocation as match funding for external funding sources to support the further expansion of the electric bike network within Exeter, connecting rail stations to employment sites including County Hall and Great Moor House.

Land purchase and scheme design continue to be an important part of the programme, ensuring that there is a continual pipeline of schemes available to bid for external funding opportunities as they arise. These include:

- Exeter Strategic Cycle Routes
- Exmouth North to Exe Estuary Link
- Wray Valley Trail (Moretonhampstead to Lustleigh)
- Tarka Trail (Meeth to Hatherleigh)
- Newton Abbot East West and Central Cycle Routes
- Larkbear Pedestrian / Cycle Bridge (Barnstaple)
- Exe Estuary Powderham to Turf Lock
- Teign Estuary
- Ruby Way
- Torrington to Tarka Trail
- Drakes Trail to Princetown (Yelverton to Dousland).

Funding bids have currently been submitted for:

- Exeter and Rural Strategic Cycle Routes (Growth Deal via Local Enterprise Partnership [LEP])
- Newton Abbot East West Cycle Route as part of Houghton Barton package (Growth Deal via LEP)
- Teign Estuary Dawlish to Teignmouth (Coastal Communities Fund).

The County Council has also been successful in securing £500,000 of revenue funding in 2016/17 from the Department for Transport (DfT) through the Sustainable Transport Transition Year funding. This will support a range of activities with schools, employers and communities in a number of locations to get the most out of investment in capital infrastructure.

Rail

The development of the Devon Metro strategy follows on from the opening of Cranbrook and Newcourt stations with works on Marsh Barton station. The start of works on the latter has been delayed by technical approvals from Network Rail and is now expected to be in early 2017. The programme also includes final signalling works to complete the Newcourt station scheme.

Design, land acquisition and preparation work continues on Cranbrook second station feasibility, St David's station forecourt masterplan (funded by Great Western Railway), Bere Alston – Tavistock, Newton Abbot station bridge extension, and Pinhoe station car park. Mid-Devon District Council and Cullompton Town Council are funding initial investigation work into a new station at Cullompton. The option for a second station at Okehampton is being investigated but is dependent on a regular weekday rail service being included in one of the new franchises.

A funding bid has been submitted to the DfT for the next stage of design work for rail infrastructure to double the frequency of services between Exeter and Honiton including the second station at Cranbrook. This is part of a wider project to also improve the punctuality and journey times of Exeter – Waterloo services and the diversionary capability for Paddington – Exeter – Plymouth services when there is disruption between Castle Cary and Exeter.

Roads

Several major schemes are on site in 2016/17 including:

- A39 Hospital Junction, Barnstaple
- A361 Portmore Roundabout, Barnstaple
- Bridge Road, Exeter (completion 17/18)
- Tithebarn Lane Phase 2, Exeter
- A379 Newcourt Junction, Exeter
- A38 Deep Lane Junction Phase 1, Sherford.

Design, land acquisition and preparation work either continues or is anticipated to start on a number of other schemes including:

- A382 A383 Houghton Barton Link, Newton Abbot
- A380 A381 Wolborough Link, Newton Abbot
- A382 Widening, Newton Abbot (construction work on southern section due to start in 2017/18)
- Dinan Way Extension, Exmouth
- · Axminster Relief Road
- A30 Honiton to Devonshire Inn
- A361 North Devon Link Road (design funded by DfT Large Local Majors programme with full bid to be submitted spring 2017 – not all funding shown in Appendix I as mainly DfT revenue funded in 2016/17)
- A38 Deep Lane Phase 2
- Tiverton EUE access (construction could start 2017/18 if sufficient Growth Deal funds are available).

4. Consultations/Representations

The programme approved by Cabinet in September 2015 reflected the consultations through the 2011-2026 Local Transport Plan and subsequent work with partners. The programme in this report similarly reflects updates from delivery and funding partners including the LEP and district councils alongside progress on Local Plan infrastructure requirements.

5. Financial Considerations

The package of schemes for 2016/17 in this report totals £29.777 million. This includes significant S106 contributions from developers and other external sources. The majority of these contributions have already been incorporated into the capital programme but it is recommended that it is further enhanced with the following as set out in Appendix I:

2016/17 Funding Source	£,000
External and developer contributions	837

The development of schemes is increasingly reliant on using external funding for design and land purchase as well as construction. Whilst included in legal agreements, the actual receipt of funds may be some time in the future. It is therefore recommended that expected external funds are forward funded where it is necessary, to enable successful funding packages. The use of forward funding will assist the earliest delivery of schemes in advance of the receipt of external contributions. The risk of delays or not receiving these receipts will be monitored to ensure there is no impact upon the delivery of the Medium Term Capital Programme in future years and contingency plans are in place.

6. Environmental Impact Considerations

An Environmental Impact Assessment was carried out for the overall strategy contained in the Devon and Torbay Local Transport plan 2011-2026. The environmental impacts of individual schemes are detailed in Cabinet or Highways and Traffic Orders Committee (HATOC) reports where relevant.

7. Equality Considerations

Where relevant to the decision, the Equality Act 2010 Public Sector Equality Duty requires decision makers to give due regard to the need to:

- eliminate discrimination, harassment, victimisation and any other prohibited conduct;
- advance equality by encouraging participation, removing disadvantage, taking account of disabilities and meeting people's needs; and
- foster good relations between people by tackling prejudice and promoting understanding.

Taking account of age, disability, race/ethnicity (includes Gypsies and Travellers), gender and gender identity, religion and belief, sexual orientation, pregnant women/new and breastfeeding mothers, marriage/civil partnership status in coming to a decision, a decision maker may also consider other relevant factors such as caring responsibilities, rural isolation or socio-economic disadvantage.

This may be achieved, for example, through completing a full Equality Impact Needs Assessment/Impact Assessment or other form of options/project management appraisal that achieves the same objective.

An Impact Assessment was completed for the Transport Capital Programme in 2014. Detailed individual Impact Assessments are carried out on larger schemes where required and included with Cabinet and HATOC reports.

8. Legal Considerations

There are no specific legal considerations. Where relevant these are considered in reports on individual schemes.

9. Risk Management Considerations

This programme has been assessed and all necessary safeguards or actions have been taken to safeguard the Council's position. The overall programme includes a degree of over programming to allow for slippage. Contingency allowances are built into scheme cost estimates and bid proposals to minimise the risk of scheme costs increasing over the available budget. These are increased for complex projects. Contingency levels are constantly being reviewed in the light of experience gained locally and nationally.

10. Public Health Impact

The considerable investment in walking, cycling and public transport identified within the programme will continue to support sustainable travel and an increase in the levels of physical activity. This is particularly focussed on encouraging regular trips such as journeys to school and work.

Many of the schemes in the programme contribute to Air Quality Management Plans developed in partnership with district councils.

Specific public health impacts associated with individual schemes are considered in relevant HATOC and Cabinet reports.

The County Council is also submitting a bid of around £1.5m to the DfT to the revenue element of the Access Fund for the promotion of sustainable transport. This will cover the three year period between 2017/18 and 2019/20 and build on the successful awards from the Local Sustainable Transport Fund and Sustainable Transport Transition Year funding up to and including 2016/17. The bid will include working with partners on the Healthy New Town project at Cranbrook.

11. Options/Alternatives

The 2016/17 programme has been designed taking into account committed schemes, the availability of funding sources, the 2011-2026 Devon and Torbay Local Transport Plan and the Cycling and Multi-use Trail Network Strategy. Detailed timings of schemes are linked to the cost, availability of match funding and deliverability as well as the growth strategies in Local Plans.

12. Reason for Recommendation/Conclusion

The programme in this report takes advantage of match funding from external sources wherever possible to make effective use of the limited direct funding available to the County Council. It meets the Council's priorities in the Strategic Plan 2014-2020 by focussing on economic growth and physical health and supporting a prosperous healthy and safe community.

Dave Black

Head of Planning, Transportation and Environment

Electoral Divisions: All

Cabinet Member for Economy, Growth and Cabinet Liaison for Exeter: Councillor Andrew Leadbetter

Cabinet Member for Highway Management and Flood Prevention: Councillor Stuart Hughes

Strategic Director, Place: Heather Barnes

Local Government Act 1972: List of Background Papers

Contact for enquiries: James Anstee

Room No. Lucombe House, County Hall, Exeter. EX2 4QD

Tel No: (01392) 383000

Background Paper Date File Reference

Nil

jja010916cab Transport Capital Programme 201617

hk 06 020916

Appendix I To PTE/16/43

Revised Local Transport Plan Programmes 2016/17

Countywide Foundation Programme	2016/17
Schemes	£,000
Countywide Bus Real Time Information	220
Devon Metro Station Programme - Newton Abbot bridge access - Jacobs	10
Devon Metro - Exmouth Public Transport Interchange	40
Devon Metro Station Programme - Pinhoe Rail Station Car Park	10
Minor scheme costs and commitments	10
Totals	290

Exeter Targeted Capital Investment & Foundation Programmes	2016/17
Schemes	£,000
Alphington Road (Ide) Park and Ride - Jacobs	22
Chudleigh Road, Alphington Realignment	20
H/W Man - HGV Routing - Exeter Lorry Ban	18
St David`s Forecourt Enhancement - Jacobs	9
Newcourt Railway Crossing	5
Exeter Strategic Cycle Network E3 & E4	100
Co-Cars: Exeter Traffic Regulation Order 2016	5
Topsham Road (South) CW Toucan Crossing upgrade	15
Exeter cycle parking	10
Devon Metro - Electric Bikes, East of Exeter Area	60

Marsh Barton Grace Road South Cycle Link	9
Zebra Crossing New North Road Clock Tower	60
Minor scheme costs and commitments	22
Totals	355

Market and Coastal Town and Rural Devon Foundation Programme	2016/17
Schemes	£,000
Strategic Cycle Network - Tarka Trail - Willingcott to Knowle	40
Meeth Quarry to River Torridge (new route) - Tarka Trail	170
Dart Cycle Network	65
Strategic Cycle Network - Tavistock to Tamar Trails	20
Local Walking & Cycling - Sidbury to Sidford - footpath/cycle route	150
Pegasus Way, Beaworthy - Phase 2	50
Barnstaple Long Bridge / Seven Brethren improvements	135
Town Centre Improvements - Queen Street, Newton Abbot - Street Scene	15
Dart Cyc Net - Newton Abbot To Bovey Walking and Cycling Route (including Accomodation Lane)	60
Local Schemes - NCN2 Missing Link Western Road, Ivybridge	30
Strategic Cycle Network - NCN28 Newton Abbot to Torbay Border	25
Local Walking & Cycling - Cycle Parking In Market and Coastal Towns	100
Bus Waiting Infrastructure Improvements	50
Kingskerswell Village Traffic Calming, Pedestrian and Cycle Scheme	587

Northern Exmouth to Exe Estuary Walking and Cycling Link	10
Newton Abbot Bus Station improved car park access (Sherborne Road)	15
Newton Abbot Central Cycle Route	20
Churchill Way Northam Controlled Pedestrian Crossing	64
Minor scheme costs and commitments	60
Totals	1,666

Market and Coastal Town and Rural Devon Targeted Capital Investment Programme	2016/17
Schemes	£,000
Dinan Way Extension - design and cost reappraisal	250
Bere Alston to Tavistock Railway	341
A382 - A383 Link Road design	126
Larkbear - Seven Brethren pedestrian and cycle bridge	58
Anchorwood/Strand Town Centre pedestrianisation and cycle bridge (Taw Bridge)	26
Cullompton Eastern Relief Road detailed design	17
Marsh Lane, Crediton - widening	42
Dart Cyc Net - A38 Crossing at Heathfield (foot/cycle bridge)	20
Urban Extension Infrastructure Design	100
Minor scheme costs and commitments	16
Totals	996

Major Schemes	2016/17
Schemes	£,000
Kingskerswell Bypass (South Devon Link Road - SDLR) - EDG	302
Barnstaple Western Bypass	94
Tithebarn Link Road Phase 2 Blackhorse Lane Link - Northern section	1,997
Tithebarn Link Road Phase 2 Blackhorse Lane Link - Southern section	350
Bridge Road Lower Cost Scheme - City Wide Highway Improvements	6,346
A379 Newcourt Junction (Sandy Park Junction)	2,290
A39/A361 Corridor - A39 Heywood Road junction	110
A39/A361 Corridor - Portmore Roundabout - EDG	1,290
Tiverton EUE Access Routes	530
Tiverton EUE Blundells Road Ph 1- Heathcote Way to Tidcombe Lane	1,000
A382 Widening Forches Cross to Jetty Marsh Stage 2 (southern phase 1)	690
A30 Honiton to Devonshire Inn	888
Roundswell A39 Pedestrian and Cycle Bridge	890
A361 North Devon Link Road	50
A382 Widening Trago Roundabout to Forches Cross (northern phase 2)	613
Deep Lane Junction - Phase 2 (southern side)	335
Deep Lane Junction - Phase 1 (northern side)	1,874
Crediton Link Road	51
Minor scheme costs and commitments	83
Totals	19,783

Other Schemes & Externally Funded	2016/17	
Schemes	£,000	
Crannaford Level Crossing	200	
Exe Estuary Trail	115	
Wray Valley Trail - Ph 2 - Steward Wood/Willford Bridge to Lustleigh	975	
The Stop Line Way	170	
Teign Estuary	50	
Devon Metro Station Programme - Newcourt (Jacobs)	160	
Devon Metro Station Programme - Marsh Barton Project Management/Other Costs	2,400	
A39 - Westaway Plain Junction Improvements (hospital junction/A39 North Road roundabout scheme)	1,077	
Dawlish Town Centre Link Phases 1-3 & Heritage Trail	1,246	
Dawlish Warren - Exeter Road Cycle Improvements	120	
Dart Cyc Net - Ogwell to Newton Abbot Town Centre and NCN	10	
Newton Abbot East/West Cycle Route Phases 2-3	65	
(New) Newcourt Way, Exeter - bus shelters	26	
(New) Heath Way / The Lamb, Totnes - zebra crossing	30	
Minor scheme costs and commitments	43	
Totals	6,687	

Programme Summary	2016/17	
Category	£,000	
Countywide Foundation	290	
Exeter Targeted Capital Investment & Foundation	355	
Market and Coastal Town and Rural Devon Foundation	1,666	
Market and Coastal Town and Rural Devon Targeted Capital Investment	996	
Major Schemes	19,783	
Other Schemes and Externally Funded	6,687	
Totals	29,777	

Funded by	2016/17
Category	£,000
Integrated Block	4,400
S106	11,515
Grant	10,838
External Contributions	373
DCC Resources (Unsupported Borrowing and capital receipts)	2,651
Totals	29,777

Enhancements to the Capital Programme	2016/17
Developer and External Contributions	£,000
Devon Metro - Exmouth Public Transport Interchange	38
St David`s Forecourt Enhancement - Jacobs	9
Zebra Crossing New North Road Clock Tower	60

Barnstaple Long Bridge / Seven Brethren improvements	72	
Dart Cyc Net - Newton Abbot To Bovey Walking and Cycling Route (including Accomodation Lane)	30	
A379 Corridor Exminster Village Improvements - traffic management/pedestrian improvements	7	
Kingskerswell Village Traffic Calming, Pedestrian and Cycle Scheme	20	
Churchill Way Northam Controlled Pedestrian Crossing	40	**
Marsh Lane, Crediton - widening	42	**
Drumbridges and Battle Road Junction	31	
Wray Valley Trail - Ph 2 - Steward Wood/Willford Bridge to Lustleigh	30	
Dawlish Town Centre Link Phases 1-3 & Heritage Trail	231	
TRO and associated works - Old County Ground development (Chieften Way), Exeter	4	
(New) Heath Way / The Lamb, Totnes - zebra crossing	30	
Crannaford Level Crossing	163	**
Tiverton EUE Access Routes	30	**
Totals	837	

^{**} Forward funded

Enhancements to the Capital programme	2016/17
Funded By	£,000
Developer Contributions	718
External Contributions	119
Totals	837